

# The AIR Centre: a framework for scientific and technological collaboration across and along the Atlantic Ocean

Jose Luiz Moutinho, Samuel Djavidnia

Atlantic from Space Workshop, Southampton, January 23-25, 2019



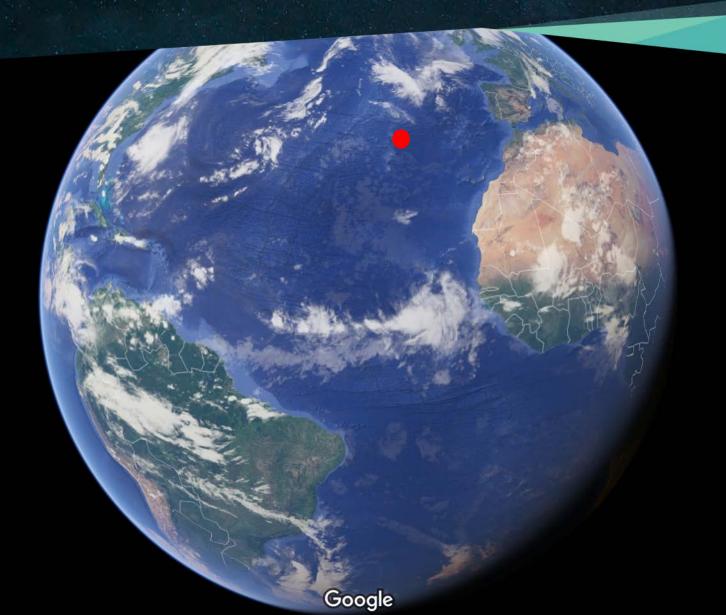
### AIR Centre / AD AIR Centre Who are we?

- Atlantic International Research Centre (AIR Centre) is the outcome of a long process of scientific diplomacy: Atlantic Interactions
- Association for the Development of the AIR Centre (AD AIR Centre) is a Portuguese not for profit association based on Terceira Island, created under Portuguese law.





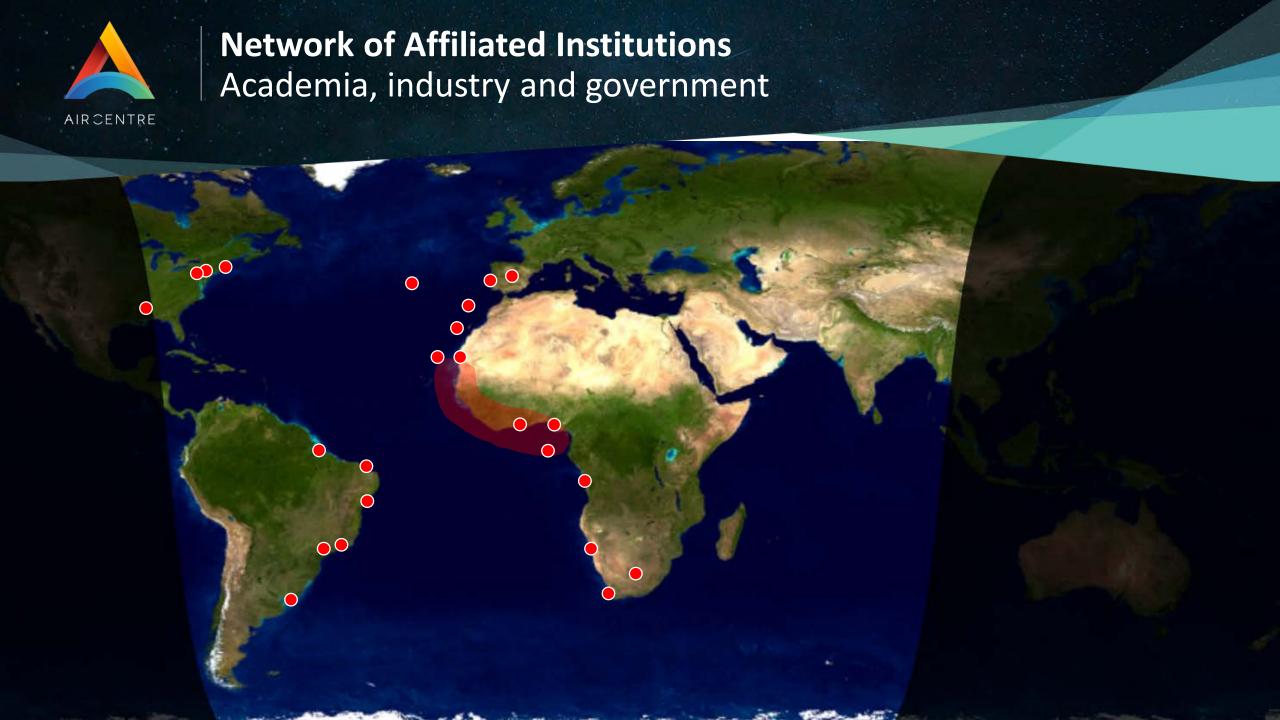
# **Headquarters**Casa da Roda, Praia da Vitoria, Ilha Terceira, Azores





### Countries Involved Core and associated countries







#### Las Palmas de Gran Canaria MoUs signed





















#### **Agreements under negotiation**MoUs and LoIs















#### Main areas of interest Convergence is key

#### Marine Resources & Biodiversity



Clean and Healthy Oceans

From Deep Sea to Outer Space



Mitigation, Adaptation to Climate Change

Renewable Offshore Energies



Data Science, Deep Learning

Infrastructures, Capacity Building, Knowledge for All





### Focus on societal impacts National priorities aligned with global challenges










































## Emphasis on capacity, institution building Workshops, fellowships, mobility of researchers


















# Workshop on Ocean and Coastal Information Macaronesia + Sao Tome and Principe













Preliminary meeting at Faial, Azores, October 29, 2018





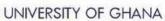
Preliminary meetings at Las Palmas de Gran Canaria, November 15, 2018



#### Leveraging existing applications, services ECOWAS MESA



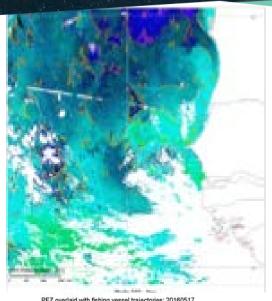


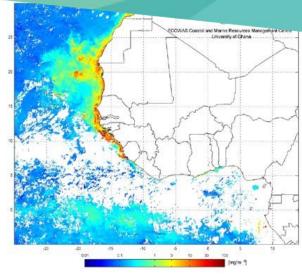


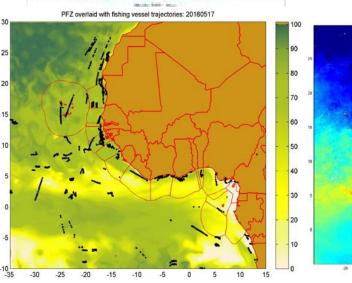


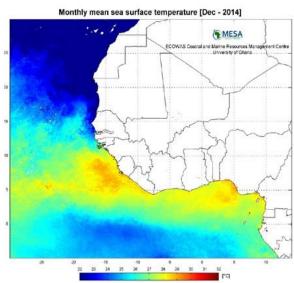


Courtesy of MESA/Kwame Adu Agyekum, ECOWAS Coastal & Marine Resources Management Centre



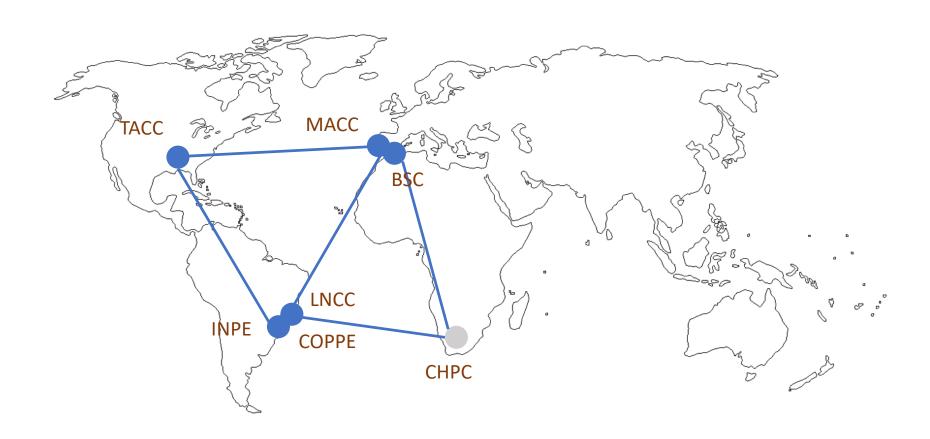








# AIR\_DataNET Global Data processing





#### AtlanticGEOSS Ocean- and coastal-based data



- Curate data for Ocean and Coasts
- Serve as a test bed and a tool for the coordination for EO All-Atlantic initiatives
- Gather user needs taking into account local / national capacities
- Develop ocean-or coastal-related products for decision makers and end user



## **GEO MBON Secretariat**Geo Blue Planet Biodiversity Thematic Node





#### **Envolving approach on EO**Partnerships, leveraging existing

- Partnering with global/regional actors
- Participating in global/regional networks
- Understanding user needs
- Supporting the integration of satellite imagery, in-situ observation data through assimilative, predictive numerical models
- Stimulating new sensing technologies and methods
- Fostering cutting-edge data science: AI, Deep Learning
- Deploying new satellite constellations
- Promoting capacity and institution building
- Providing, facilitating new services and products
- Foster policies for resource economics and service value



#### Typical collaboration framework Bottom-up approach with strong Top-down support

Definition of high priority topics

Countries / affiliated organizations and AIR Centre

Identification of key needs/requirements

AIR Centre and international stakeholders

Elaboration of the initiative

Countries / affiliated organizations and AIR Centre

Implementation of the activities

Industry / research organizations

**Service Fruition** 

User communities

Impact evaluation (feedback loop)

AIR Centre and end users



# Outcome of the Canary Islands 5<sup>th</sup> High Level Dialogue Decision-making oriented / Problem-solving approach

Deploying new satellite constellations e.g. Cubesats & micro-launchers offer new low-cost & multilateral value & conshilities...

Develop new sensing technologirs

Big Data integration & fostering cutting-edge data science: artificial intelligence, deep learning, etc ...

New understanding of the earth system, from event-scale physics & biogeochemistry to climate & ecosystem variability...



Resource economics & establishing economic/socio-economic value and return on investment

Developing & exploiting innovative marine robotics, autonomous sensing technologies & applications...

Copernicus

constellations through

new network derived

science products,

Global and regional assimilative, predictive ocean models providing data integration, forecasting and a wide range of high value applications...

Developing user codesigned marine services to transition from research -> operations & realise value & impact...

Improved ocean governance, public/private partnerships, and inclusive blue economic growth...

palue & impact...
inclu



## Emphasis on capacity, institution building Workshops, fellowships, mobility of researchers

#### **Secretariat**

- Joaquin Brito joaquin.brito@aircentre.org
- José Luiz Moutinho
  jose.moutinho@aircentre.org

- Frank Neumannfrank.neumann@aircentre.org
- Tania Li Cheng tania.cheng@aircentre.org

www.aircentre.org