

SATELLITE IMAGES SENTINEL IN THE CECOES 1-1-2







BASIC FUNCTIONS CECOES 1-1-2

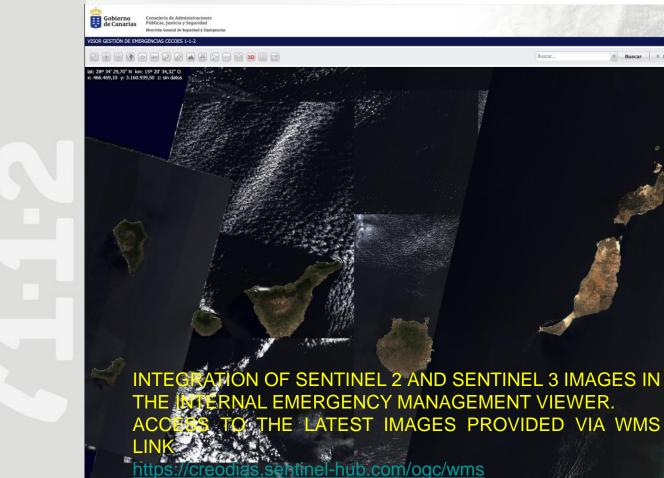
- RECEIVE EMERGENCY CALLS FROM CITIZENS IN THE CANARY ISLANDS (SPAIN).
- MOBILIZE EMERGENCY RESOURCES, POLICE, FIREFIGHTERS, SANITARY, CIVIL PROTECTION, ETC. FOR THE ATTENTION OF RISK SITUATIONS.
- MONITORING AND COORDINATION OF CIVIL PROTECTION EMERGENCIES IN THE CANARY ISLANDS: FOREST FIRES, VOLCANIC RISK, FLOODS, DANGEROUS GOODS, ETC.











https://services.sentinel-hub.com/ogc/wms/

Q Contenido Leyenda Capas Base Temáticas CECOES 1-1-2 🖃 🗹 Capas 🗃 🦲 1. SEGURIDAD 3 Canalana 2. SANIDAD a 🛄 3. EXTINCIÓN Y SALVAMENTO H 4. RIESGOS 3 C 5. ELEMENTOS VULNERABLES G 6. IMÁGENES SATELITALES G.1 SENTINEL SENTINEL2 último SENTINEL3 diario SENTINEL2 NVDI último 🛚 🧰 6.2 EUMETSAT 📃 Calima Máscara 3 CINFOMETEO GOBCAN TIEMPO REAL B 08. ACTIVACIONES PLANES CCAA

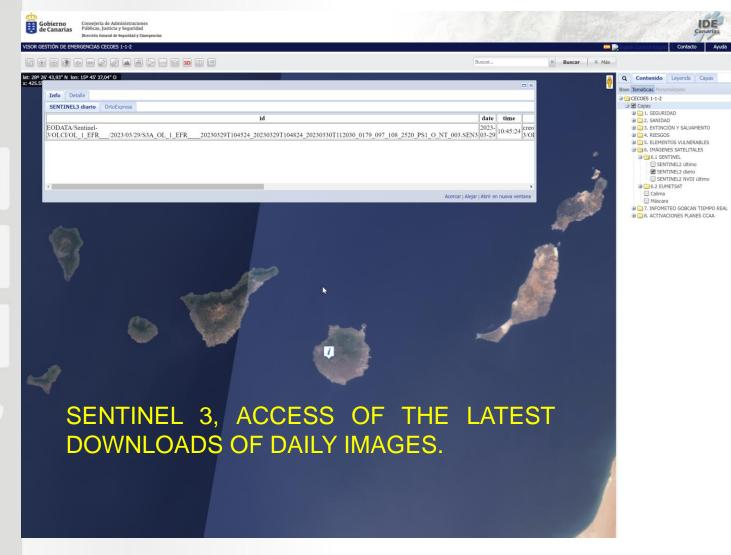
Contacto

2

× Buscar × Más

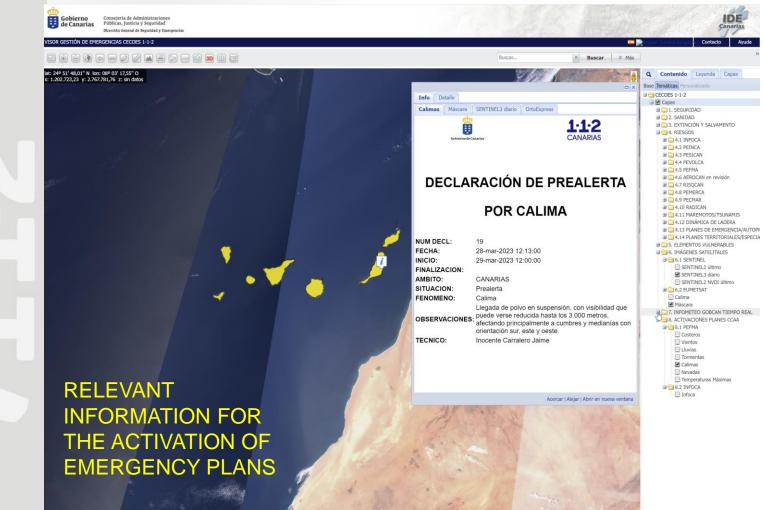












GsC











